



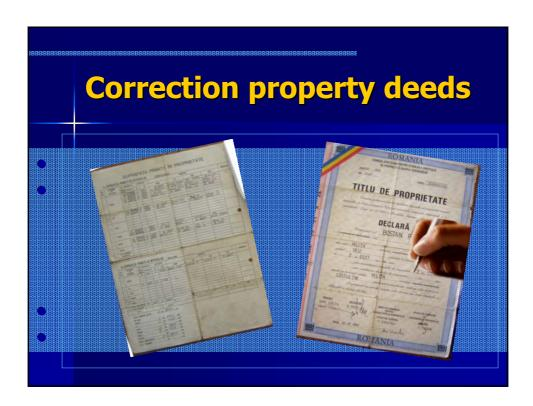
Agreement landowners

- Landowners List (~450)
- Meeting with local people, presentation design plan in Local Council and schools from Prisecani and Costuleni villages
- Discussion with another stakeholders
- Engagement two persons from every village to help us









Situation both land


Hectares PRISACANI COSTULENI TOTAL			
BOTH	125,61	3,61	129,22
LAND RENT	5,52	.0	5,52
MAYORALITY	31,02	3,8	34,8 <u>2</u>
Canft Buy	45,27	8,59	53,86
	207,42	16	223,42



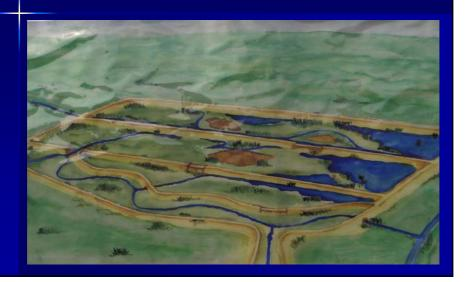
PROBLEMS

- Difficulty to identify landowners
- Many landowners (380) with small parcel (600 - 3600 sm)
- Absence of parcel plan
- A lot of mistake on property deeds
- Devalorization Euro 2004 2006 and increase fast price of land
- Some landowners and successors wasn't in Romania





Design Ciobarciu Wetland



Wetland Management

C R

0

nmutus bas gairds at bastew galbooli



- grazing in same areas for limited extension reed (1 2 cows/ha)
- :bnstiew of celifylics
 - beilmil cbeer ent pnittuo
 - hunting only outside wetland
 - recreativ fishing only extra sesion for reproduction
 - limited trafic in wetland in sesion for reproduction



Management Plan will be a document works.

Now Ciobarciu Wetland is site: CIS - Natura 2000



